

TROPICAL CYCLONE BULLETIN NO. 22

Super Typhoon EGAY (DOKSURI) Issued at 8:00 PM, 25 July 2023

Valid for broadcast until the next bulletin at 11:00 PM today.

EGAY CONTINUES TO MAINTAIN ITS STRENGTH AS IT CONTINUES TO THREATEN NORTHERN LUZON

Location of Center (7:00 PM)

The center of the eye of Super Typhoon EGAY was estimated based on all available data including those from Aparri Doppler Radar at 135 km East Northeast of Aparri, Cagayan (18.8°N, 122.8°E)

Intensity

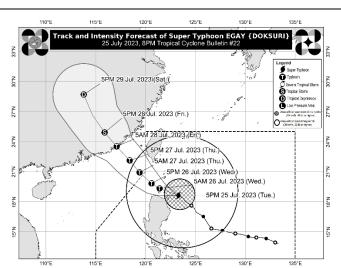
Maximum sustained winds of **185 km/h** near the center, gustiness of up to **230 km/h**, and central pressure of **925 hPa**

Present Movement

Northwestward at 15 km/h

Extent of Tropical Cyclone Winds

Strong to typhoon-force winds extend outwards up to 680 km from the center



TRACK AND INTENSITY FORECAST								
Date and Time	Center Position				sity	Movement		
	Lat. (°N)	Lon. (°E)	Location	MSW (km/h)	Cat.	dir. and speed (km/h)		
12-Hour Forecast 5:00 AM 26 July 2023	19.3	121.4	Over the coastal waters of Calayan, Cagayan	175	ΤY	WNW 20		
24-Hour Forecast 5:00 PM 26 July 2023	19.8	120.6	Over the coastal waters of Calayan, Cagayan	165	ΤY	WNW 10		
36-Hour Forecast 5:00 AM 27 July 2023	20.9	119.4	255 km West of Itbayat, Batanes (OUTSIDE PAR)	155	ΤY	NW 15		
48-Hour Forecast 5:00 PM 27 July 2023	22.1	118.4	385 km West Northwest of Itbayat, Batanes (OUTSIDE PAR)	150	ΤY	NW 15		
60-Hour Forecast 5:00 AM 28 July 2023	23.5	117.1	575 km West Northwest of Itbayat, Batanes (OUTSIDE PAR)	130	ΤY	NW 15		
72-Hour Forecast 5:00 PM 28 July 2023	24.9	115.9	760 km Northwest of Itbayat, Batanes or in the vicinity of Guangdong Province, China (OUTSIDE PAR)	85	TS	NW 15		
96-Hour Forecast 5:00 PM 29 July 2023	28.7	113.8	1,200 km Northwest of Extreme Northern Luzon or in the vicinity of Hunan, China (OUTSIDE PAR)	55	TD	NNW 20		



WFFC, BIR Road, Diliman, Quezon City

bagong.pagasa.dost.gov.ph







TROPICAL CYCLONE BULLETIN NO. 22

Super Typhoon EGAY (DOKSURI) Issued at 8:00 PM, 25 July 2023

Valid for broadcast until the next bulletin at 11:00 PM today.

TROPICAL CYCLONE WIND SIGNALS (TCWS) IN EFFECT							
TCWS No.	Luzon	Visayas	Mindanao				
5	Babuyan Islands	-	-				
Wind threat: Typhoon- force winds	Warning lead time: 12 hours Range of wind speeds: 185 km/h (Beaufort 12) Potential impacts of winds: Extreme threat to life and property						
4 Wind threat:	The northern portion of Cagayan (Santa Ana, Gonzaga, Claveria, Sanchez-Mira, Pamplona, Abulug, Ballesteros, Aparri, Buguey, Santa Teresita, Camalaniugan, Santa Praxedes)	-	-				
Typhoon- force winds	Warning lead time: 12 hours Range of wind speeds: 118 to 184 km/h (Beaufort 12) Potential impacts of winds: Significant to severe threat to life and propert	y					
3 Wind threat: Storm-force winds	The northeastern portion of Isabela (Divilacan, Maconacon, Palanan, Santa Maria, San Pablo, Santo Tomas, Cabagan, Tumauini), the rest of Cagayan, Apayao, Ilocos Norte, northern portion of Kalinga (Rizal, Pinukpuk, Balbalan), Batanes, and the northern portion of Abra (Tineg, Lagayan, Lacub, Danglas)	-	-				
	Warning lead time: 18 hours Range of wind speeds: 89 to 117 km/h (Beaufort 10 to 11) Potential impacts of winds: Moderate to significant threat to life and property						
2 Wind threat: Gale-force winds	The rest of Isabela, northern and central portion of Aurora (Dilasag, Casiguran, Dinalungan, Dipaculao), Quirino, the rest of Kalinga, northeastern portion of Nueva Vizcaya (Kasibu, Quezon, Diadi, Bagabag, Ambaguio, Villaverde, Solano, Bayombong), Ilocos Sur, the rest of Abra, Mountain Province, Ifugao, northern portion of Benguet (Bakun, Mankayan, Buguias, Kabayan, Kibungan, Atok) and the northern portion of La Union (Bangar, Sudipen, Luna, Balaoan, Santol)	-	-				
	Warning lead time: 24 hours Range of wind speeds: 62 to 88 km/h (Beaufort 8 to 9) Potential impacts of winds: Minor to moderate threat to life and property						
1 Wind threat: Strong winds	The northern and central portion of Quezon (Pitogo, Calauag, Infanta, Lopez, Guinayangan, Unisan, Plaridel, Quezon, Alabat, Padre Burgos, Mauban, General Nakar, Perez, Agdangan, Gumaca, Atimonan, Real, Tagkawayan, Lucena City, Pagbilao, Lucban, Sampaloc, City of Tayabas, Dolores, Sariaya, Candelaria, Tiaong, San Antonio) including Polillo Islands, the rest of Aurora, the rest of Nueva Vizcaya, the rest of Benguet, the rest of La Union, Nueva Ecija, Pangasinan, Tarlac, Zambales, Bulacan, Pampanga, Bataan, Cavite, Metro Manila, Rizal, Laguna, Camarines Norte, northern portion of Camarines Sur (Siruma, Tinambac, Goa, Lagonoy, Caramoan, Cabusao, Sipocot, Garchitorena, Ragay, Del Gallego, Calabanga, Presentacion, Lupi), northern portion of Catanduanes (Pandan, Bagamanoc, Panganiban, Viga, Caramoran) and the northern portion of Batangas (Talisay, City of Tanauan, Santo Tomas, Balete, Malvar, Lipa City)	-	-				
	Warning lead time: 36 hours Range of wind speeds: 39 to 61 km/h (Beaufort 6 to 7) Potential impacts of winds: Minimal to minor threat to life and property						



WFFC, BIR Road, Diliman, Quezon City

Page 2 of 4

Checked by: SFD





TROPICAL CYCLONE BULLETIN NO. 22

Super Typhoon EGAY (DOKSURI) Issued at 8:00 PM, 25 July 2023

Valid for broadcast until the next bulletin at 11:00 PM today.

HAZARDS AFFECTING LAND AREAS

Heavy Rainfall Outlook

Forecast accumulated rainfall from today to tomorrow afternoon

- Above 200 mm: the northern portion of mainland Cagayan including Babuyan Islands, Batanes, Ilocos Norte, Ilocos Sur, Apayao, and Abra
- 100-200 mm: Benguet, the northern portion of La Union and the western portion of Kalinga
- 50-100 mm: Isabela, the northern portion of Zambales, the rest of Cagayan, the rest of Ilocos Region, and the rest of Cordillera Administrative Region.

Forecast accumulated rainfall from tomorrow afternoon to Thursday afternoon

- 100-200 mm: Batanes, Ilocos Norte, the northern portion of Ilocos Sur, and the western portions of Apayao and Abra
- **50-100 mm:** Benguet, La Union, Pangasinan, the western portions of Kalinga and Mountain Province, and the rest of Apayao.

Forecast rainfall are generally higher in elevated or mountainous areas. Under these conditions, **flooding and raininduced landslides are highly likely** especially in areas that are highly or very highly susceptible to these hazards as identified in hazard maps and in localities that experienced considerable amounts of rainfall for the past several days.

The Southwest Monsoon enhanced by EGAY will continue to bring occasional to monsoon rains over the western portions of Central Luzon, Southern Luzon, and Visayas in the next three days. For more information, refer to **Weather Advisory #6 for Southwest Monsoon** issued at 11:00 AM today and the **24-Hour Public Weather Forecast and Outlook** at 4:00 PM today.

Severe Winds

Extreme impacts from typhoon-force winds may be experienced within the areas under Wind Signal No. 5. Significant to severe impacts from typhoon-force winds may be experienced within the areas under Wind Signal No. 4. Moderate to significant impacts from storm-force winds may be experienced within the areas under Wind Signal No. 3. Minor to moderate impacts from gale-force winds are possible within any of the areas where Wind Signal No. 2 is in effect. Minimal to minor impacts from strong winds are also possible within any of the areas where Wind Signal No. 1 is hoisted.

The wind signals warn the public of the general wind threat over an area due to the tropical cyclone. Local winds may be slightly stronger/enhanced in coastal and upland/mountainous areas exposed to winds. Winds are less strong in areas sheltered from the prevailing wind direction.

EGAY and the enhanced Southwest Monsoon will continue to bring gusty conditions over the following areas not under any Wind Signal, especially in coastal and upland/mountainous areas exposed to winds:

• Today: Luzon, Visayas, Zamboanga Peninsula, Basilan, Sulu, Tawi-Tawi, and the northern portions of Northern Mindanao and Caraga.

- Tomorrow: Luzon and Visayas
- Thursday: Luzon and Western Visayas

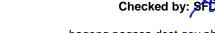
HAZARDS AFFECTING LAND AREAS

Coastal Inundation

There is a **high risk of storm surge** which may cause **flooding in the low-lying and exposed coastal areas** of Batanes, Cagayan including Babuyan Islands, Isabela, Ilocos Norte, and Ilocos Sur. Maximum surge heights may exceed 3.0 m is some of the warning areas. For more information refer to Storm Surge Warning #7 issued at 2:00 PM today.



WFFC, BIR Road, Diliman, Quezon City



Page 3 of 4





TROPICAL CYCLONE BULLETIN NO. 22

Super Typhoon EGAY (DOKSURI) Issued at 8:00 PM, 25 July 2023

Valid for broadcast until the next bulletin at 11:00 PM today.

HAZARDS AFFECTING COASTAL WATERS

Under the influence of EGAY, a **Gale Warning is in effect** over several coastal waters along the seaboards of Luzon and Visayas and Northeastern Mindanao.

Rough to high or very high seas: Sea travel is risky for most vessels. All mariners are advised to remain in port or seek safe harbor until winds and waves subside.

Rough to very rough seas: Sea travel is risky for small seacrafts. For larger vessels, operating in gale conditions requires experience and properly equipped vessels. Mariners without proper experience or operating ill-equipped vessels are advised to remain in port or seek safe harbor.

For more information, refer to Gale Warning #6 issued at 5:00 PM today.

In the next 24 hours, EGAY will also bring moderate to rough seas (2.0 to 3.5 m) over the coastal waters outside the Gale Warning area along the western, northern and eastern seaboards of Mindanao. Mariners of small seacrafts are advised to take precautionary measures when venturing over these waters. If inexperienced or operating ill-equipped vessels, avoid navigating in these conditions.

TRACK AND INTENSITY OUTLOOK

- EGAY is forecast to move west northwestward in the next 24 hours before turning generally northwestward and cross the Luzon Strait. On the track forecast, it is forecast to make landfall or pass very close to Babuyan Islandsnortheastern mainland Cagayan area between late evening today and tomorrow morning. Slight northward or southward shift in this segment of the track (but within the forecast confidence cone) may result in a landfall or close approach over northern mainland Cagayan or Batanes.
- After passing the Babuyan Islands, EGAY will turn northwestward or north northwestward and pass over the waters south of Taiwan. It is forecast to exit the Philippine Area of Responsibility on Thursday morning. Outside the PAR region, EGAY will cross the Taiwan Strait and make landfall in the vicinity of Fujian, China on Friday morning.
- EGAY is forecast to weaken its intensity in the next 12 hours. Afterwards, weakening trend may begin due to increasing interaction with the rugged terrain of Northern Luzon and Taiwan. Further weakening is expected outside the PAR region due to increasingly unfavorable environment and the eventual landfall over the landmass of China.

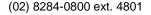
Considering these developments, the public and disaster risk reduction and management offices concerned are advised to take all necessary measures to protect life and property. Persons living in areas identified to be highly or very highly susceptible to these hazards are advised to follow evacuation and other instructions from local officials. For heavy rainfall warnings, thunderstorm/rainfall advisories, and other severe weather information specific to your area, please monitor products issued by your local PAGASA Regional Services Division.

The next tropical cyclone bulletin will be issued at 11:00 PM today.

DOST-PAGASA



WFFC, BIR Road, Diliman, Quezon City



bagong.pagasa.dost.gov.ph

Checked by: SFD

Page 4 of 4